# The Christie Neighbourhood Forum Car Parking Project Update



April 2017



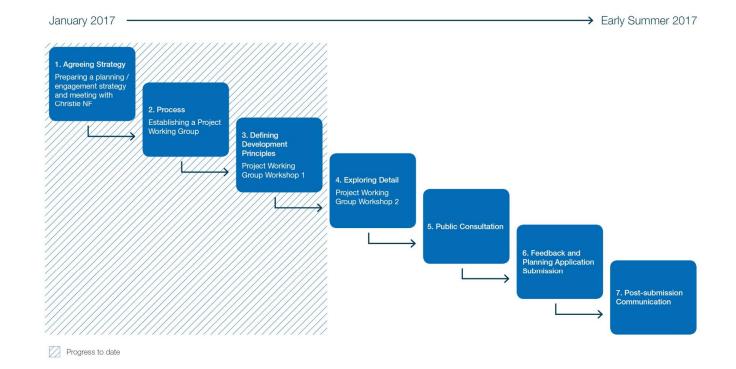


### What will we cover?

- Progress to Date
- Project / Neighbourhood Working Group Workshop One (Findings and Actions)
- HS2 Update
- Project / Neighbourhood Working Group Workshop Two (Proposed Agenda)
- Next Steps



#### Progress to Date





#### Neighbourhood Working Group 1





## Summary of Comments – Arup Presentation

| Comment  |   |
|--|---|
| Do/have the numbers provided take into account the number of in blue badge (disabled) spaces? Demand? Accessibility? | Needs to consider range of scenarios – best to worst case                       |
| Is there a significant demand in the area for blue badge spaces?   | How to factor in changes in staff patterns – 7 day weeks?                       |
| What is the accessibility to blue badge spaces?  | Location of backroom staff?   |
| low does staff no. of spaces translate to the demand for car<br>arking?  | Impact of car parking charges?  |
| hat can be done to make figures more reliable / representative of<br>e wider Christie site – IPSOS / MORI polls?     | Analysis of patient parking patterns (above the current 30%)                    |
| ave the trends of the GTP being plotted? If so what does this tell us bout the practicality of the plan?             | Location of backroom staff?   |
| Plot trends of GTP? vs assumptions to demonstrate performance nd therefore need?                                     | How to factor in changes in staff patterns – 7 day weeks?                       |
| What would demand be with 60% modal shift achieved?  | How to factor in surveys in light of contractors currently working in the area? |

### Summary of Comments – Round Table Discussion 1

| Comments   |   |  |
|--|---|--|
| Blue badge holders + impacts   | Impacts of HS2 on capacity of Golden Lion site                            |  |
| School + safety issues associated with traffic movements                   | Potential Underground parking?  |  |
| Pressures on areas outside of s.106 – displacement of vehicles/area review | More labelling of staff cars?   |  |
| Impact on pollution/air quality  | More emphasis on park + ride  |  |
| 3 hour restrictions/s.106 applicability                                    | Need to consider impacts on Maggies Centre                                |  |
| Other local growth + pressures   | Disaggregate support for improvements to parking from need for structures |  |
| Issue with house types + lack of off-street parking                        | What forms 'necessary' staff parking?                                     |  |
| Poor enforcement of parking restrictions                                   | Roads could be made 'smarter' to improve capacity                         |  |



### Summary of Comments – Round Table Discussion 2

| Comment  |  |  |
|--|--|--|
| Design of car parks to be soft in the landscape                          | Desire to stay within Strategic Planning Framework parameters                                |  |
| Use of timber/green walls as a material where appropriate                | Respect former building line on Golden Lion site   |  |
| Surface treatment to soften impact                                       | Need to fully consider access/egress + bottlenecks/mitigation                                |  |
| Golden Lion: Brick over tier, with lighter facades on upper levels       | Functioning of road system – Cotton Lane Jct. not working, exacerbated by Blue Badge Parking |  |
| Green neighbourhood = natural materials                                  | Concern over light intrusion   |  |
| Impact on Maggie's Centre – Amenity, Views, Proximity                    | Need to retain Withington Green  |  |
| Provide key worker accommodation/ Garden Space to front/top of car parks | Need to offset carbon emissions. Concern over air quality                                    |  |
| Preference for basement car parking to reduce massing                    | Golden Lion Site and access holding back   |  |
| Require buffer zone to adjacent properties                               | Priority to electric car users. Charging points?   |  |
| Potential to extend closer to nurses residences                          | Step building back with height   |  |

**Turley** 

### Neighbourhood Working Group 1 – Outcomes / Actions

| Theme  | Action   |
|--|--|
| Justification for the tiered car park  | The Project Team to review and present its detailed justification at NWG2.   |
| Environmental impacts (air quality, transportation, light intrusion, noise etc). | The Project Team have commissioned a suite of<br>environmental surveys to assess the impacts of the<br>scheme and identify any appropriate mitigation to<br>avoid adverse impacts. |
| Detailed design considerations   | AFL to review and present detailed design that will be presented at NWG2   |



### HS2 Update

- Met HS2 in March 2016
- Joint working arrangement agreed





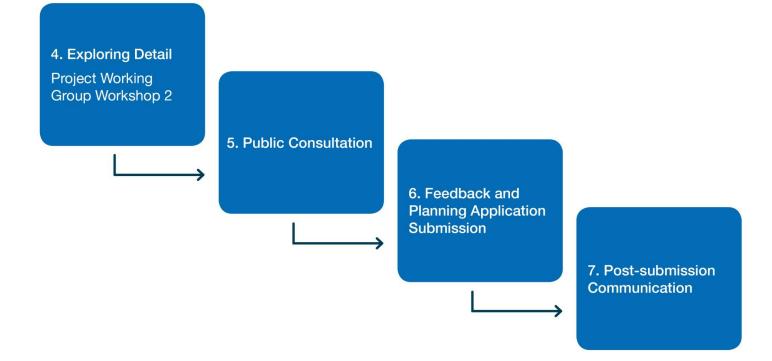
## Project / Neighbourhood Working Group 2

- To take place in May 2017
- Session Agenda
  - Presentation on draft Car Parking Justification
  - Explore detailed design principles
  - Identify Public Consultation methods
  - Question and Answer Session






#### Next Steps





## Questions?





#### Contact us

Pete Rowe, Turley Planning





0808 168 8296

**Turley**